

SEC - U.S. 287 & ELLIS LN. | ± 25.512 AC

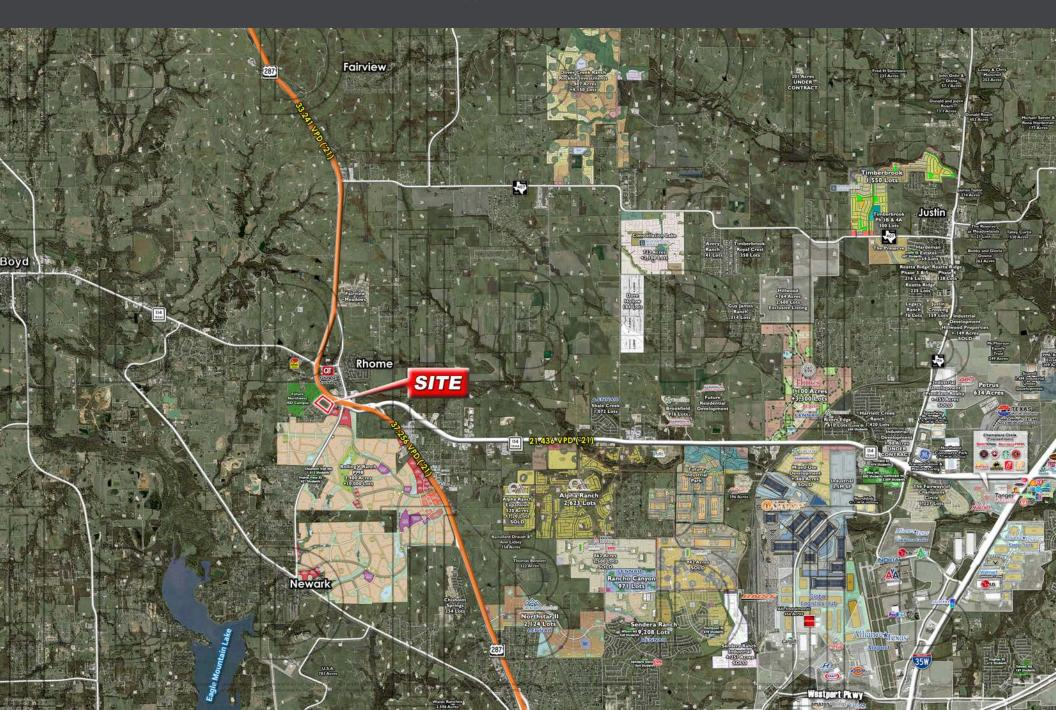
RHOME ETJ, TX | WISE COUNTY | NORTHWEST I.S.D | LAND FOR SALE

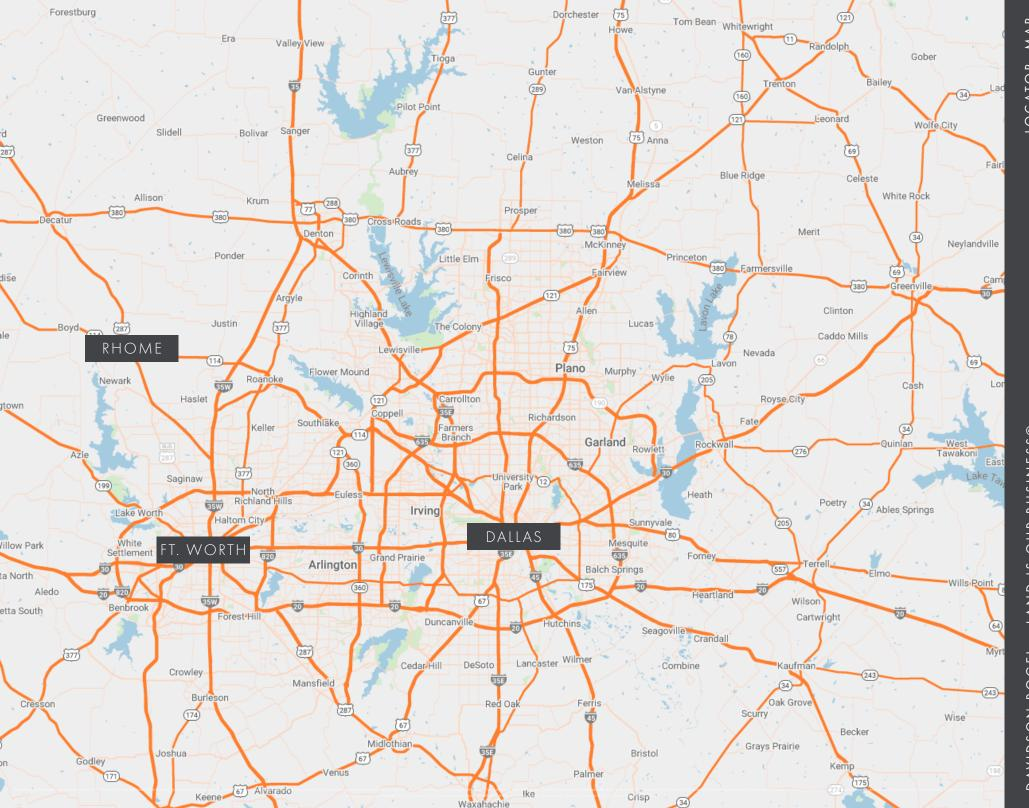
BEN SHERMAN

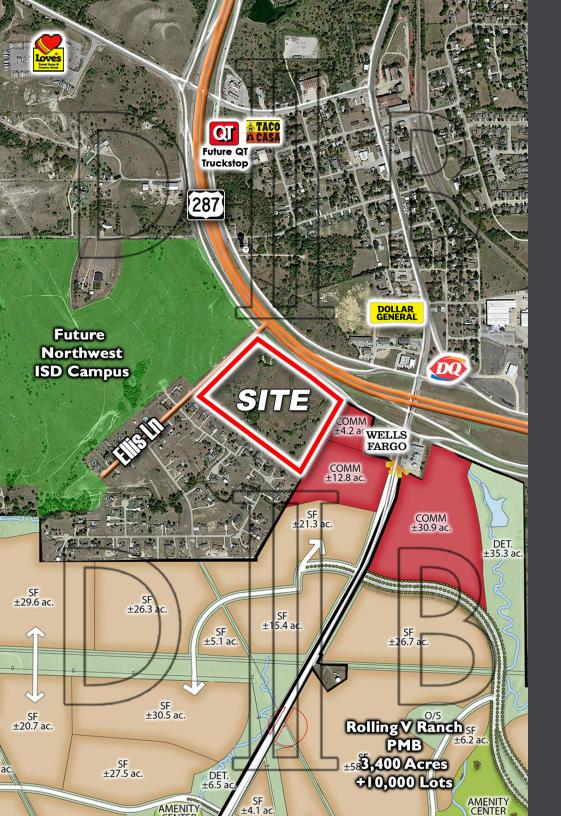
BSherman@db2re.com 214.526.3626 x 128

U.S. 287 & ELLIS LN.

WIDE AERIAL







PROPERTY INFORMATION



SIZE: ± 25.512 AC



TRAFFIC COUNTS: U.S. 287: 37,256 VPD





DEMOGRAPHICS

	1 Mile	3 Miles	5 Miles
2023 Population	1,472	5,699	16,923
% Proj Growth 2023-2028	1.52%	4.72%	7.09%
2023 Average HH Income	\$117,110	\$123,370	\$111,819
2023 Median HH Income	\$84,233	\$88,540	\$81,835

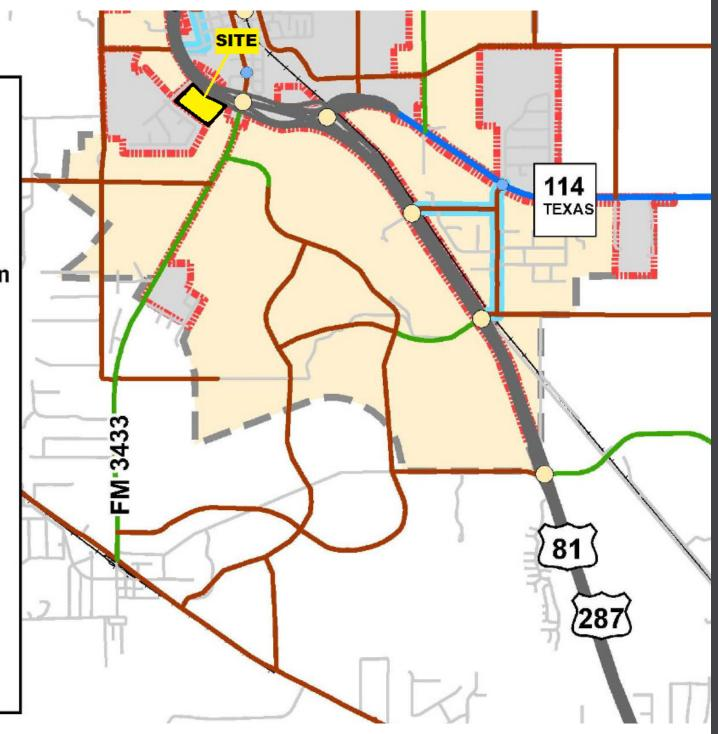
Any projections used are speculative in nature and do not represent the current or fluture performance of the site and therefore should not be relied upon. We make no guarantee or warranty regarding the information contained in this flyer. You and your acknowled south profession should perform a detailed, independent, investigation for the property to determine whether it meets your containations and the Self-developed should be representation or warranty with respect to the accuracy of the Submission Items, and Buyer acknowledges that it is relying on its own investigations to determine the accuracy of the Submission Items.

1. Devotion A. Board Budder Even (12. Or 2004) budder Even (12. Or 2004) budder Even (12. Or 2004).

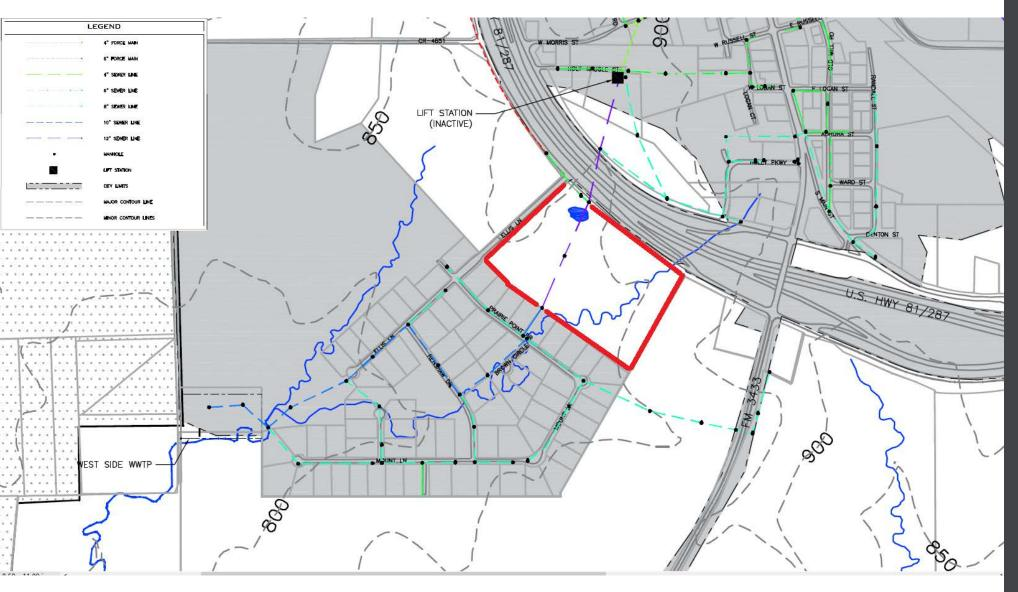


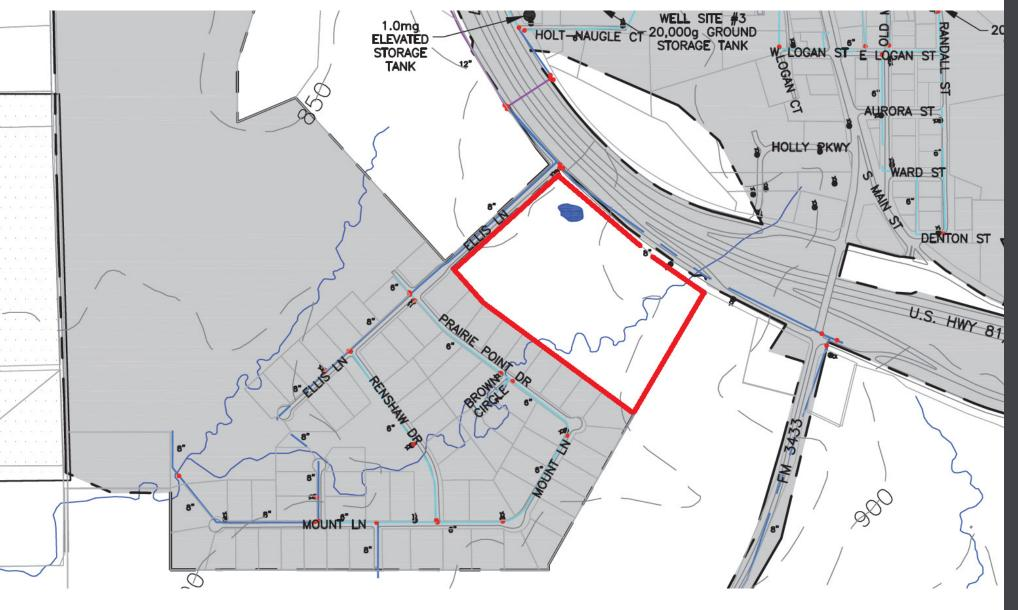


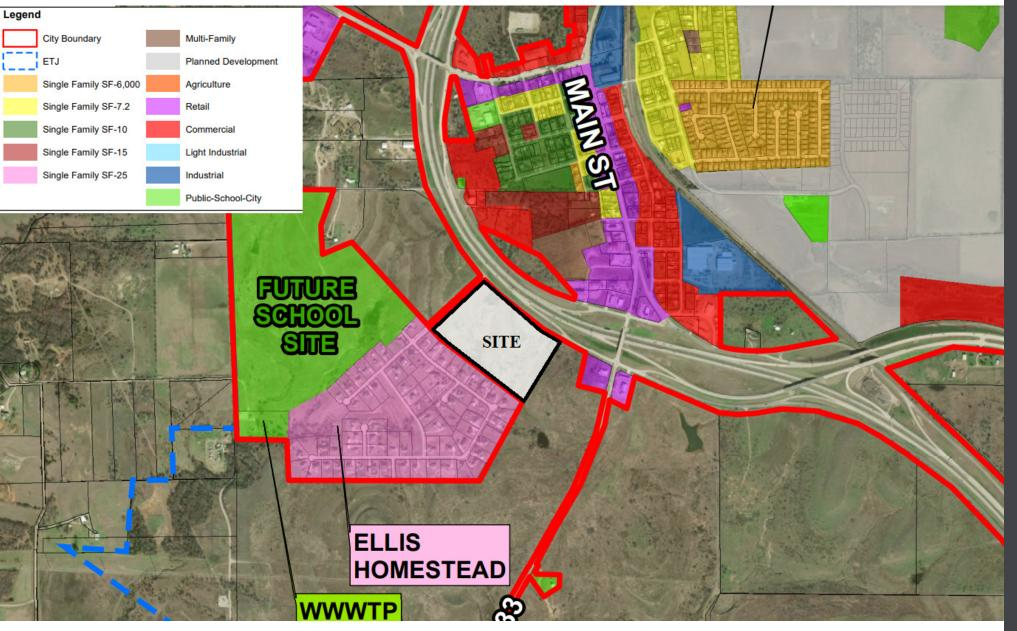
Legend Intersections SHORT TERM LONG TERM Master Thoroughfare Plan **FREEWAY** PRINCIPAL ARTERIAL **MAJOR ARTERIAL** MINOR ARTERIAL **EXISTING ROADS** TRAFFIC CALMING OLD RHOME SECTIONS RR City Boundary **ETJ**











LEGAL DESCRIPTION

TRACT I

BECINNING of the South corner of the tract being described herein at a 1/2-inch iron roof board in the Northwesterly right-of-sey line of Elis Lone for the Cast corner of Lot B. Page 433. Pils Records Misc County, Tenso, From which a 1/2-inch iron coff found for the North corner of Lot 1, Block 2 of said Elis Homestead bears \$42'19'16'\tilde{\tau}\$, and the said of Lot 1, Block 2 of said Elis Homestead bears \$42'19'16'\tilde{\tau}\$, and a said the said of Lot 1, Block 2 of said Elis Homestead bears \$42'19'16'\tilde{\tau}\$, and the said the s

hCRC M2*916*% with the Northeastery fire of soid Lot 1, Bock 1 and the Northeastery fire of the removalence of that certain contact M6.64% over the cell filled for the certain contact M6.64% over the cell filled for the cell filled filled filled for the cell filled fil

THENCE with the East line of said 7.141 acre tract of land, the distances:

NOZ'20'54°E, possing at a distance of 420.14 feet a 5/8-inch iron rod found for reference and continuing an sold course for a tolal distance of 446.70 feet to a noil set in Courty Road 465 and the North Rea of sold 27.73.1 cere troat of land for the Northwest corner of sold 7.141 acre troat of land and the Northwest corner of sold 7.141 acre troat of land and the Northwest corner of sold 7.141 acre troat of land and the Northwest corner of sold rort herein described;

https://doi.org/10/17/.gote-dead-government-government-government-government-government-government-government-government-government-government-government-government-government-government-government-government-government-government-government-government-government-government-government-government-government-government-government-government-government-government-government-government-government-government-government-government-government-government-government-government-government-government-government-government-government-government-government-government-government-government-government-government-government-government-government-government-government-government-government-government-government-government-government-government-government-government-government-government-government-government-government-government-government-government-government-government-government-government-government-government-government-government-government-government-government-government-government-government-government-government-government-government-government-government-government-government-government-government-government-government-government-government-government-government-government-government-government-government-government-government-government-government-government-government-government-government-government-government-government-government-government-government-government-government-government-government-government-government-government-government-government-government-government-government-government-government-government-government-government-government-government-government-government-government-government-government-government-government-government-government-government-government-government-government-government-government-government-government-government-government-government-government-government-government-government-government-government-government-government-government-government-government-government-government-government-government-government-government-government-government-government-government-government-

THENCE with the West right-of-way line of sold U.S. Highway 287 and the West line of sold 16.80 acre tract of land, the following courses and distances:

THENCE N421916*W, continuing with the Northeosterly line of sold Elis Homesteod, a distonce of 229,90 feet to a 1/2-inch iron roof found in the Southeosterly right-of-way line of Elis Loren for the North Conner of Lot 1, 1866; 2 of sold Elis Homesteod and line of Isola Loren for the North Conner of Lot 1, 1866; 2 of sold Elis Homesteod, from which a 1/2-inch iron roof found for the East corner of Lot 1, 1866; 4 of sold Elis Homesteod, from which a 1/2-inch iron roof found for the East corner of Lot 1, 1866; 4 of sold Elis Homesteod bern Nat'y 16*W, a distance of 80.000 feet.

TREATE NATIONALLY, with the Suchesterly right-of-way line of side title (see not or Subtensities) and or side title research or distinct or 684.4 has for a 17-2-ion from rod found in the Southwesterly line of that certain collect 16.80 over treat of load described in the deed to the State of freez, recorded to Volume 277, Popel 44, Deed Park 184. The state of the Subtensities of the Suchesterly right-of-way line of U.S. Highway the Milk 184. The state of the Subtensities of the Sub

S32'48'09'E, a distance of 109.85 feet to a 1/2-inch iron rod found for corner S48'30'09"E, a distance of 160.50 feet to a TXDOT manument found for corner;

S54'27'09"E, a distance of 837.22 feet to a TXDOT manument found in the Southeasterly line of soid 275,71 acre tract of land for the North corner of soid 422.476 acre tract of land and the East corner of soid tract herein described;

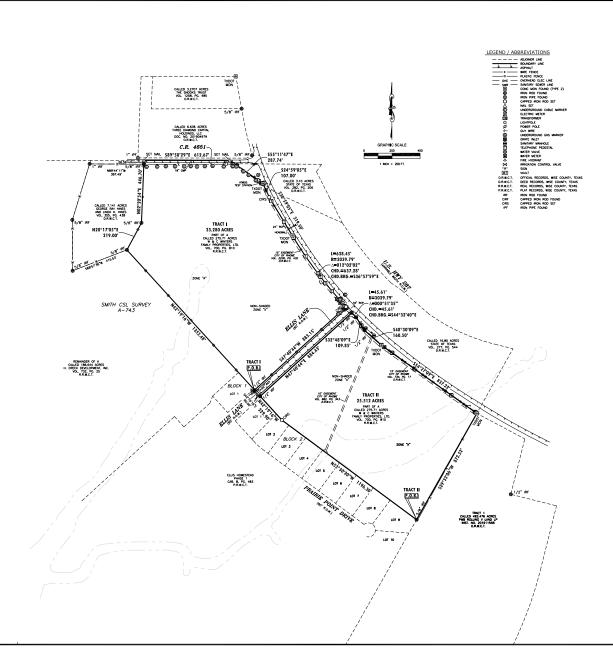
THENCE S29'33'06'W, with the Northwesterly line of sold 492.476 acre tract of land and the Southeasterly line of sold 275.71 acre tract of land, a distance of 872.52 feet to the POINT OF BEDINNING and containing 25.512 acres of land.

The surveyor has not obstracted the sile. This survey relies on the title search from Alama Title Insurance, OF No. ATD-40-6000402100493, effective date: March 23, 2021, issue date: April 30, 2021.

4. This original work is protected under copyright lows, Title 17 United States Code Sections 101 and 102. All violations will be prosecuted to the fullest extent of the law. This survey is being provided solely for the use of the recipients rounded and not forces has been created, appears or implied, to copy the survey except on a necessary in conjunction with the original transcription, which shall take pitch with thirty (20) days from the odio supposed to the signature line herein.

pace aroun larry (Jul) days more no does deposite to the spectrum less reserved.

5. Flood Statement, the majority of this sits is abuted in Non-madeat Zone X² on the a small portion of this site is situated in Zone X² in the City of Momes, Site County, Sees according to RMM map number 464970000, odes dECUENTS, in 2011. Nonling this sitement does not imply but the number 464970000, odes dECUENTS in 2011. So 2011. Nonling this sitement does not imply but the number 464970000, odes dECUENTS of 2011. So 2011. Nonline sitement of the sitement and the country of the sitement of the si



SCHEDULE B NOTES

- 10a. Rights of parties in pos
- 10b. Rights of tenants in possession, as tenants only, under unrecorded lease

- 10e. All leases, grants, exceptions or reservations of coal, lignite, oil, gas and other minerals, together with all rights, privileges, and immunities relating thereto, oppearing in the Public Records whether listed in Schedule 8 or not. There may
- water, grotts, ecopions or reservation of more interest to or exhibitions and to all cost, figure, all gas and other miners, and at a first state of the cost, figure, all gas and other miners, and at rights. If the cost of the cost of
- 10h. An jurnecorded lease with certain terms, covenants, conditions and provisions Collected Agreement of Lease the documents Leaser CA. Els one delle, Bess Diss Recording Date: August 14, 1956 Recording Date: August 14, 1956 Recording Date: August 15, 1956
- 5. Easement(s) and rights incidental thereto, as granted in a document: Granted to: City of Rhome Newtones has provided in solid document Newtones are provided in solid document The Recording No: in Volume 2236, Page 432, Deed Records, Wise County, Te Affects as shown.

- Com. Eosement(s) and rights incidental thereto, as granted in a document: Cranted to: City of Rhome Purposer, & provided in solid document Purposer, & provided in solid document Recording No: in Volume 863, Page 343, Deed Records, Wise County, Texas Does not affect subject tract.

TITLE SURVEY
TRACT I - 33.280 ACRES
TRACT II - 25.512 ACRES
IN THE SMITH CSL SURVEY, A-743 WISE COUNTY, TEXAS



PELD BOOK N/A

PELD BOOK 95

DATE 03/25/2021

DATE 06/21/2021

CHICKED 87M

DATE 06/21/2021

MTGC 00, N/A

THE CO. ALAMO THE

G.F. NO. ATO-40-600003

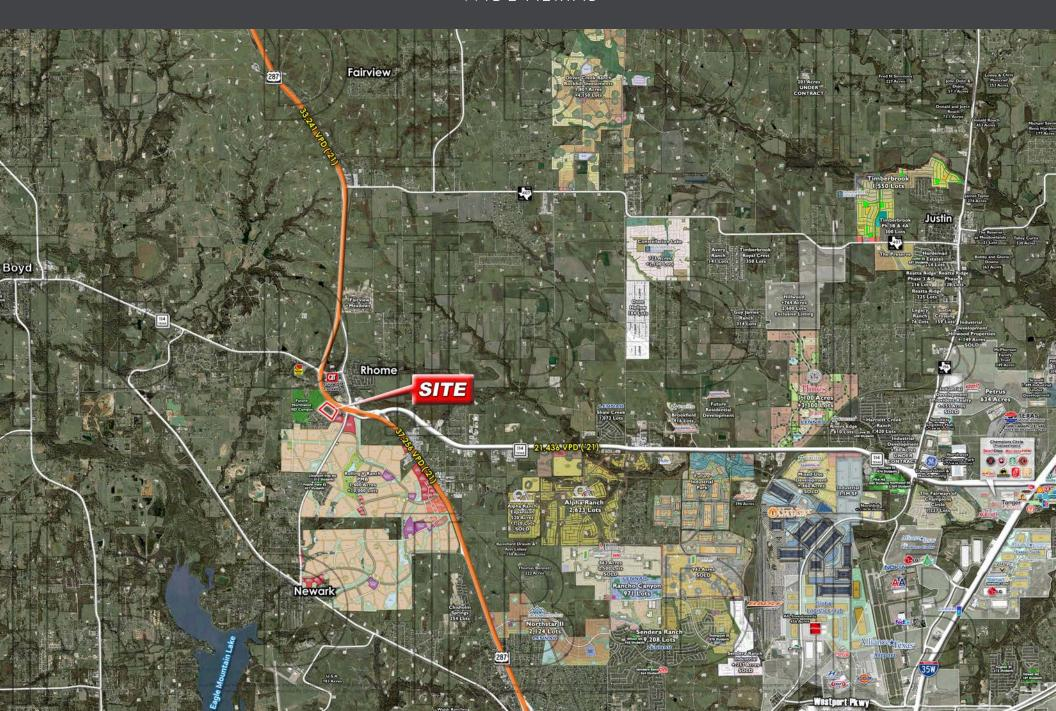
SCALE 1"-180" SEA LION INVESTMENTS, LP AND/OR ASSIGNS



6410 SOUTHWEST BLVD, STE. 127 FORT WORTH, TX 76109 (817) 554-1805 www.londpoint.net TBPELS REG. NO. 10194220

U.S. 287 & ELLIS LN.

WIDE AERIAL



U.S. 287 & ELLIS LN.

DISCLAIMER

APPROVED BY THE TEXAS REAL ESTATE COMMISSION FOR VOLUNTARY USE.

TEXAS LAW REQUIRES ALL REAL ESTATE LICENSEES TO GIVE THE FOLLOWING INFORMATION ABOUT BROKERAGE SERVICES TO PROSPECTIVE BUYERS, TENANTS, SELLERS AND LANDLORDS. (01A TREC NO. OP-K)

INFORMATION ABOUT BROKERAGE SERVICES:

Before working with a real estate broker, you should know that the duties of a broker depend on whom the broker represents. If you are a prospective seller or landlord (owner) or a prospective buyer or tenant (buyer), you should know that the broker who lists the property for sale or lease is the owner's agent. A broker who acts as a subagent represents the owner in cooperation with the listing broker. A broker who acts as a buyer's agent represents the buyer. A broker may act as an intermediary between the parties if the parties consent in writing. A broker can assist you in locating a property, preparing a contract or lease, or obtaining financing without representing you. A broker is obligated by law to treat you honestly.

IF THE BROKER REPRESENTS THE OWNER:

The broker becomes the owner's agent by entering into an agreement with the owner, usually through a written - listing agreement, or by agreeing to act as a subagent by accepting an offer of subagency from the listing broker. A subagent may work in a different real estate office. A listing broker or subagent can assist the buyer but does not represent the buyer and must place the interests of the owner first. The buyer should not tell the owner's agent anything the buyer would not want the owner to know because an owner's agent must disclose to thew owner any material information known to the agent.

IF THE BROKER REPRESENTS THE BUYER:

The broker becomes the buyer's agent by entering into an agreement to represent the buyer, usually through a written buyer representation agreement. A buyer's agent can assist the owner but does not represent the owner and must place the interests of the buyer first. The owner should not tell a buyer's agent anything the owner would not want the buyer to know because a buyer's agent must disclose to the buyer any material information known to the agent.

IF THE BROKER ACTS AS AN INTERMEDIARY:

A broker may act as an intermediary between the parties if the broker complies with The Texas Real Estate License Act. The broker must obtain the written consent of each party to the transaction to act as an intermediary. The written consent must state who will pay the broker and, in conspicuous bold or underlined print, set forth the broker's obligations as an intermediary. The broker is required to treat each party honestly and fairly and to comply with The Texas Real Estate License Act. A broker who acts as an intermediary in a transaction:

- (1) shall treat all parties honestly;
- (2) may not disclose that the owner will accept a price less than the asking price unless authorized in writing to do so by the owner; buyer: and
- (3) may not disclose that the buyer will pay a price greater than the price submitted in a written offer unless authorized in writing to do so by the buyer; and
- (4) may not disclose any confidential information or any information that a party specifically instructs the broker in writing not to disclose unless authorized in writing to disclose the information or required to do so by The Texas Real Estate License Act or a court order or if the information materially relates to the condition of the property. With the parties' consent, a broker acting as an intermediary between the parties may appoint a person who is licensed under The Texas Real Estate License Act and associated with the broker to communicate with and carry out instructions of one party and another person who is licensed under that Act and associated with the broker to communicate with and carry out instructions of the other party.

IF YOU CHOOSE TO HAVE A BROKER REPRESENT YOU:

You should enter into a written agreement with the broker that clearly establishes the broker's obligations and your obligations. The agreement should state how and by whom the broker will be paid. You have the right to choose the type of representation, if any, you wish to receive. Your payment of a fee to a broker does not necessarily establish that the broker represents you. If you have any questions regarding the duties and responsibilities of the broker, you should resolve those questions before proceeding.

DAVIDSON BOGEL REAL ESTATE, LLC	9004427	INFO@DB2RE.COM	214-526-3626
LICENSED BROKER / BROKER FIRM NAME	LICENSE NO.	EMAIL	PHONE
MICHAEL EDWARD BOGEL II	598526	EBOGEL@DB2RE.COM	214-526-3626
DESIGNATED BROKER OF FIRM	LICENSE NO.	EMAIL	PHONE
BEN SHERMAN	768762	BSHERMAN@DB2RE.COM	214-526-3626
SALES AGENT/ASSOCIATE'S NAME	LICENSE NO.	EMAIL	PHONE



Information About Brokerage Services

Texas law requires all real estate license holders to give the following information about brokerage services to prospective buyers, tenants, sellers and landlords.

TYPES OF REAL ESTATE LICENSE HOLDERS:

- A BROKER is responsible for all brokerage activities, including acts performed by sales agents sponsored by the broker.
- A SALES AGENT must be sponsored by a broker and works with clients on behalf of the broker.

A BROKER'S MINIMUM DUTIES REQUIRED BY LAW (A client is the person or party that the broker represents):

- Put the interests of the client above all others, including the broker's own interests;
- Inform the client of any material information about the property or transaction received by the broker;
- Answer the client's questions and present any offer to or counter-offer from the client; and
- Treat all parties to a real estate transaction honestly and fairly.

A LICENSE HOLDER CAN REPRESENT A PARTY IN A REAL ESTATE TRANSACTION:

AS AGENT FOR OWNER (SELLER/LANDLORD): The broker becomes the property owner's agent through an agreement with the owner, usually in a written listing to sell or property management agreement. An owner's agent must perform the broker's minimum duties above and must inform the owner of any material information about the property or transaction known by the agent, including information disclosed to the agent or subagent by the buyer or buyer's agent.

AS AGENT FOR BUYER/TENANT: The broker becomes the buyer/tenant's agent by agreeing to represent the buyer, usually through a written representation agreement. A buyer's agent must perform the broker's minimum duties above and must inform the buyer of any material information about the property or transaction known by the agent, including information disclosed to the agent by the seller or seller's agent.

AS AGENT FOR BOTH - INTERMEDIARY: To act as an intermediary between the parties the broker must first obtain the written agreement of *each party* to the transaction. The written agreement must state who will pay the broker and, in conspicuous bold or underlined print, set forth the broker's obligations as an intermediary. A broker who acts as an intermediary:

- Must treat all parties to the transaction impartially and fairly;
- May, with the parties' written consent, appoint a different license holder associated with the broker to each party (owner and buyer) to communicate with, provide opinions and advice to, and carry out the instructions of each party to the transaction.
- Must not, unless specifically authorized in writing to do so by the party, disclose:
 - o that the owner will accept a price less than the written asking price;
 - o that the buyer/tenant will pay a price greater than the price submitted in a written offer; and
 - o any confidential information or any other information that a party specifically instructs the broker in writing not to disclose, unless required to do so by law.

AS SUBAGENT: A license holder acts as a subagent when aiding a buyer in a transaction without an agreement to represent the buyer. A subagent can assist the buyer but does not represent the buyer and must place the interests of the owner first.

TO AVOID DISPUTES, ALL AGREEMENTS BETWEEN YOU AND A BROKER SHOULD BE IN WRITING AND CLEARLY ESTABLISH:

- The broker's duties and responsibilities to you, and your obligations under the representation agreement.
- Who will pay the broker for services provided to you, when payment will be made and how the payment will be calculated.

LICENSE HOLDER CONTACT INFORMATION: This notice is being provided for information purposes. It does not create an obligation for you to use the broker's services. Please acknowledge receipt of this notice below and retain a copy for your records.

Davidson Bogel Real Estate, LLC	9004427	info@db2re.com	214-526-3626
Licensed Broker /Broker Firm Name or Primary Assumed Business Name	License No.	Email	Phone
Michael Edward Bogel II	598526	ebogel@db2re.com	214-526-3626
Designated Broker of Firm	License No.	Email	Phone
Ben Sherman	768762	bsherman@db2re.com	214-526-3626
Licensed Supervisor of Sales Agent/ Associate	License No.	Email	Phone
N/A	N/A	N/A	N/A
Sales Agent/Associate's Name	License No.	Email	Phone
Buyer/Ten	ant/Seller/Landlord	Initials Date	